

# P9.112 A Storm-Scale Analysis of the 29 May 2013 Tornado Event across East-Central New York

## Motivation

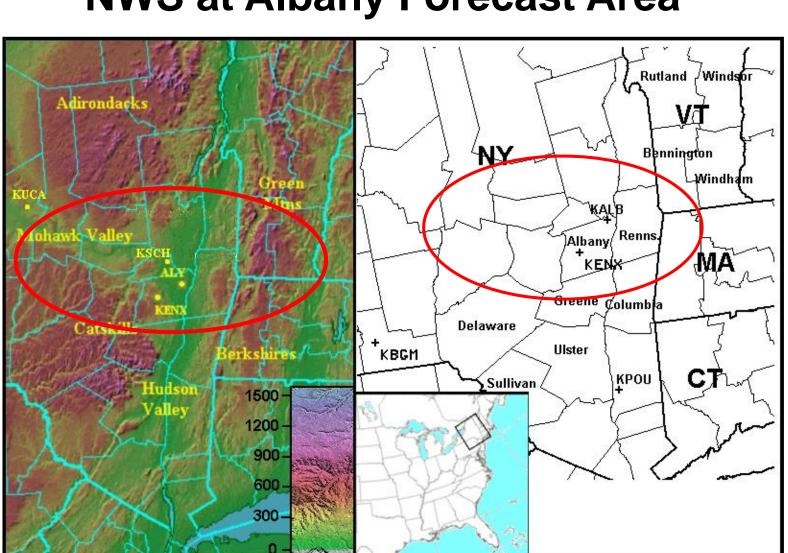
• EF2 Tornadoes in the Albany Forecast Area are rare (80% are EF0/EF1)

- CSTAR IV V Goals (2010 Present)
- (1) To examine severe weather cases with application of the new (April 2012) dual polarization radar data (differential reflectivity, correlation coefficient, and specific differential phase)
- (2) Expand ALY Tornado V<sub>r</sub>-R Shear Climatology from 1998-2000 in COMET partners project

CSTAR Grant #: NA01NWS4680002

### Outline

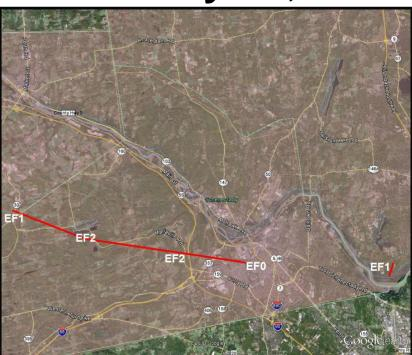
- Tornado Climatology
- Brief Synoptic Overview
- Mesoscale Analysis: SPC Rapid Refresh
- Review of Correlation Coefficient with Tornadic Debris Signatures
- Storm-scale Analysis with new V-R Shear Nomogram



### NWS at Albany Forecast Area

Area of focus is the Mohawk River Valley, Capital Region, Northern Catskills, Taconics, and Berkshires

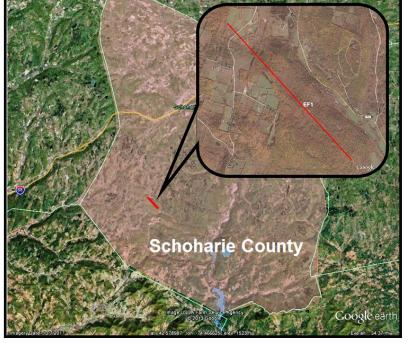
May 29, 2013 Tornadoes



EF1/EF2 tornado in Montgomer and Schenectady Counties & EF1 in Saratoga County



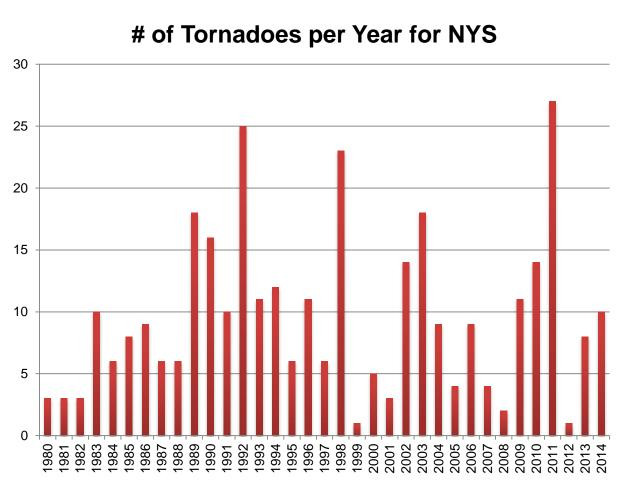
EF1 damage in Scotch Bush Montgomery County, NY

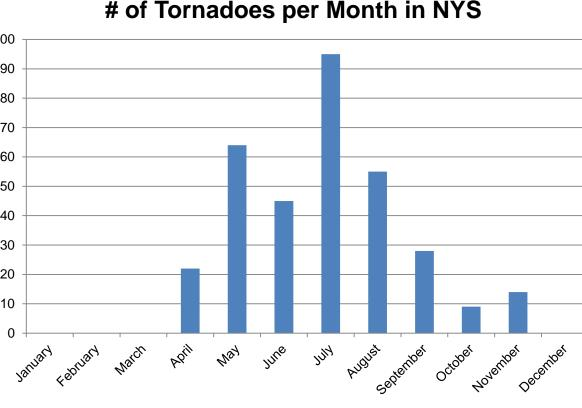


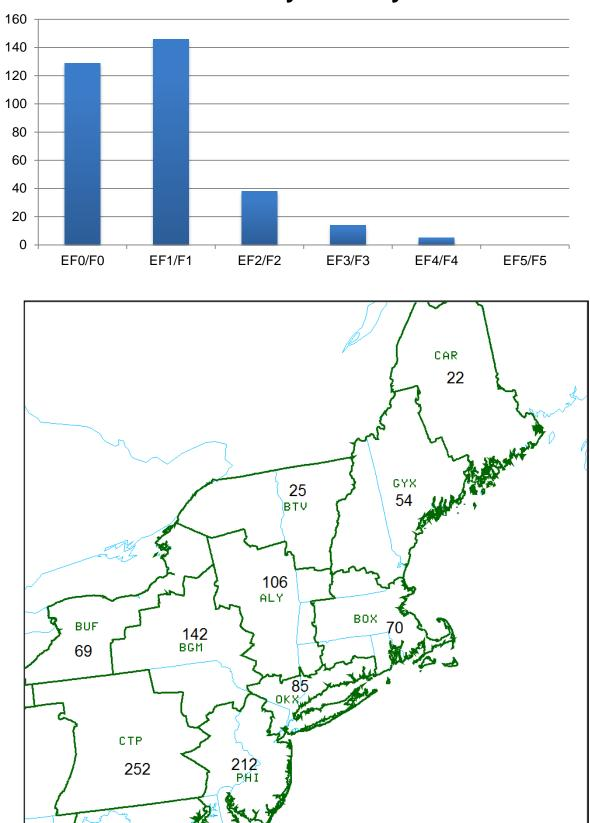
EF1 Tornado in mountainous Schoharie Co.



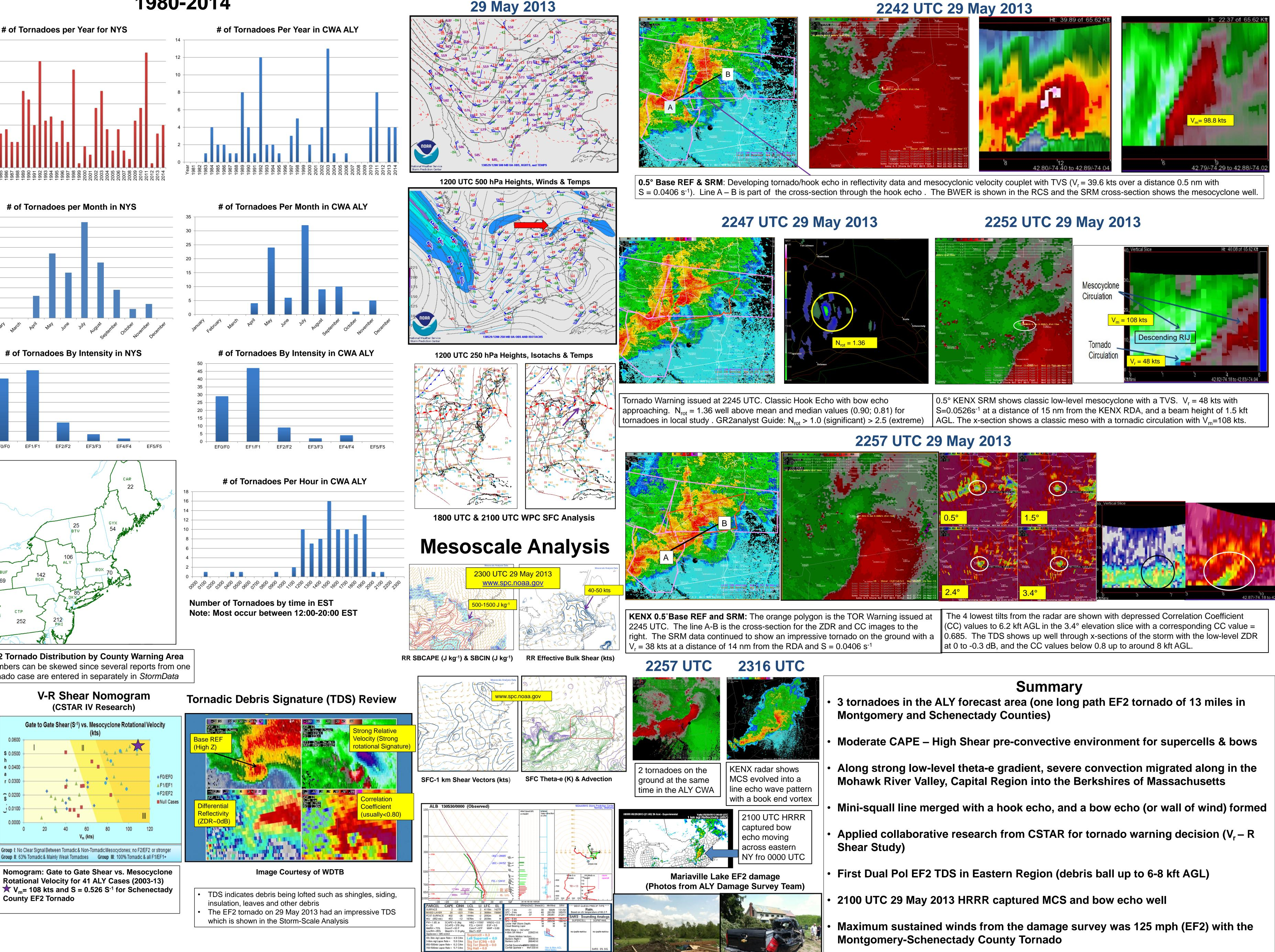
EF2 damage in Mariaville, Schenectady County, NY





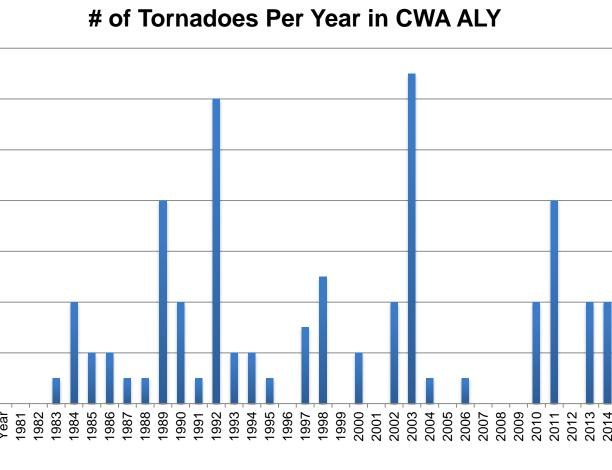


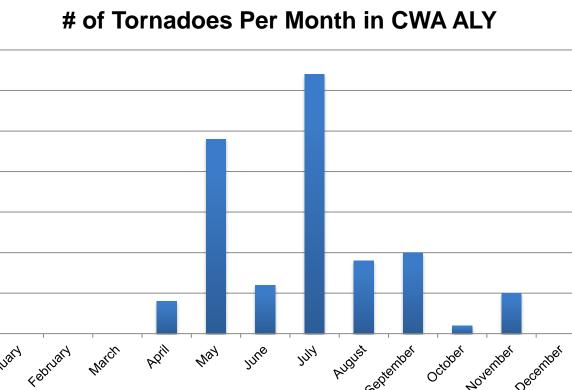
1980-2012 Tornado Distribution by County Warning Area **Note**: Numbers can be skewed since several reports from one tornado case are entered in separately in *StormData* 

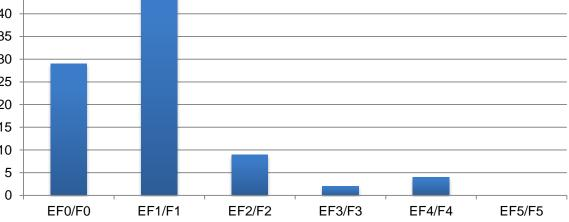


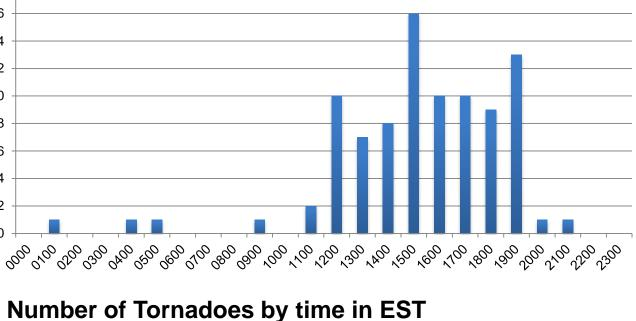
Thomas A. Wasula, Brian J. Frugis, Ian R. Lee & Luigi F. Meccariello NOAA/National Weather Service, Albany, NY

# **Tornado Climatology** 1980-2014

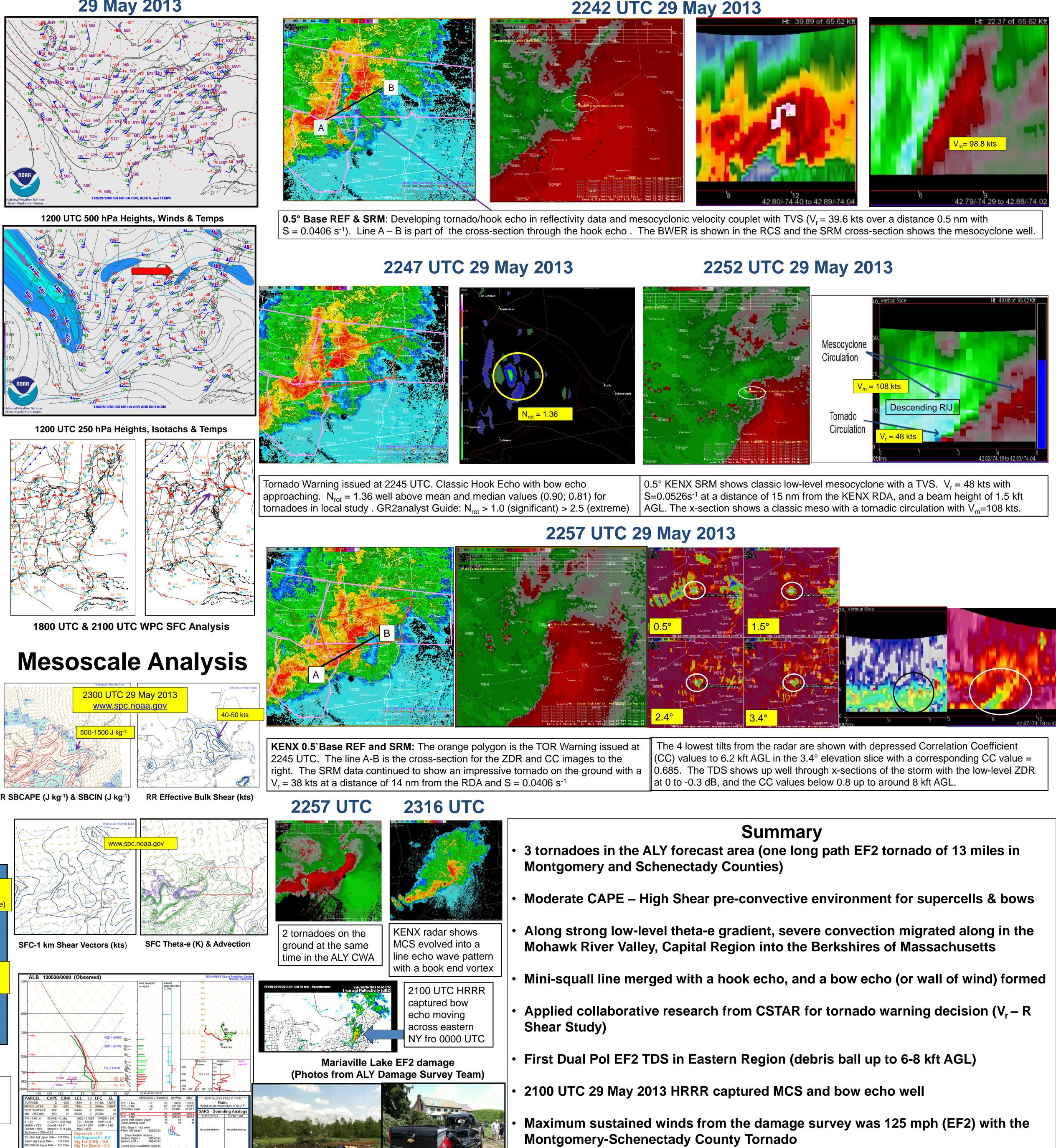





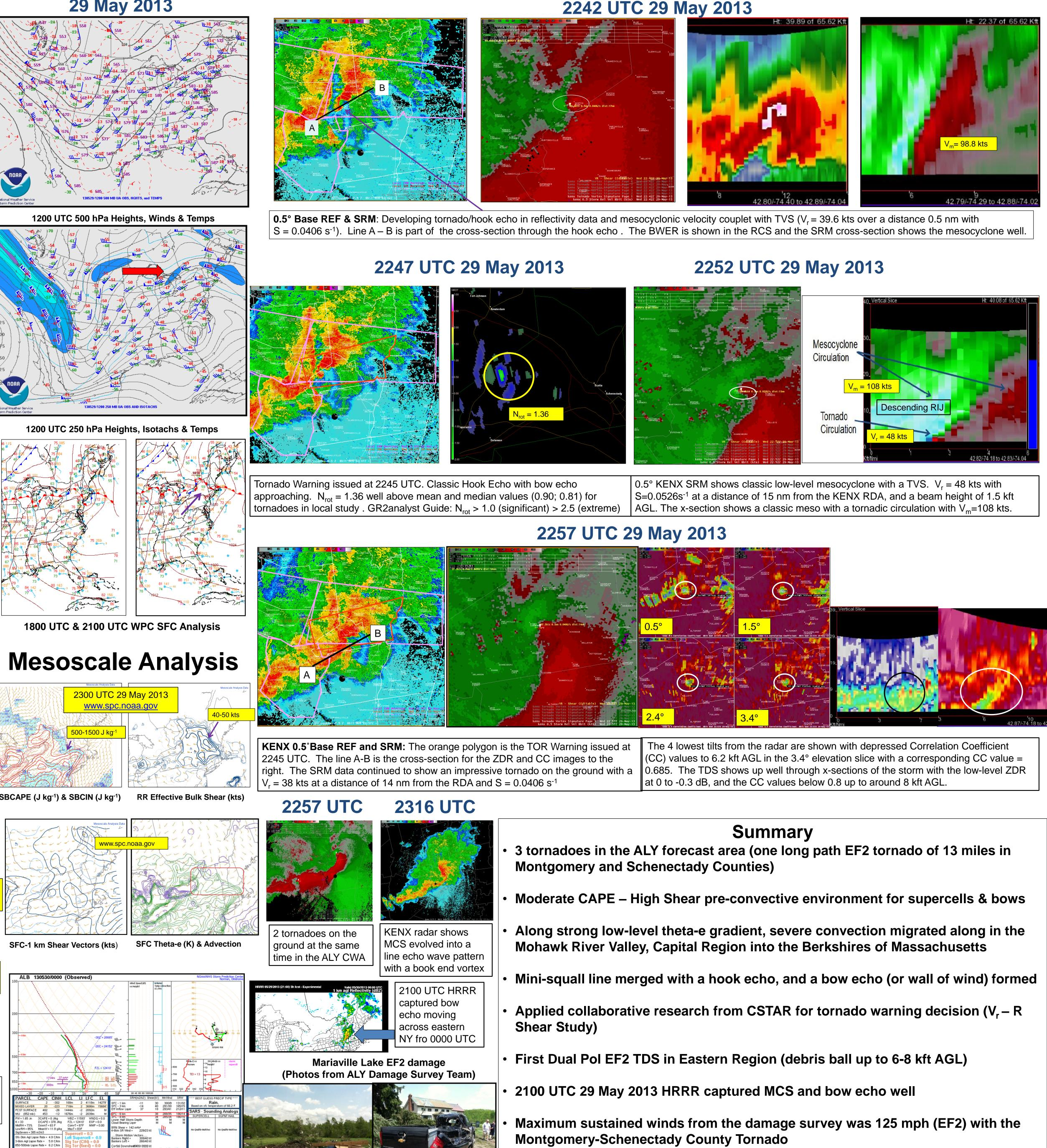


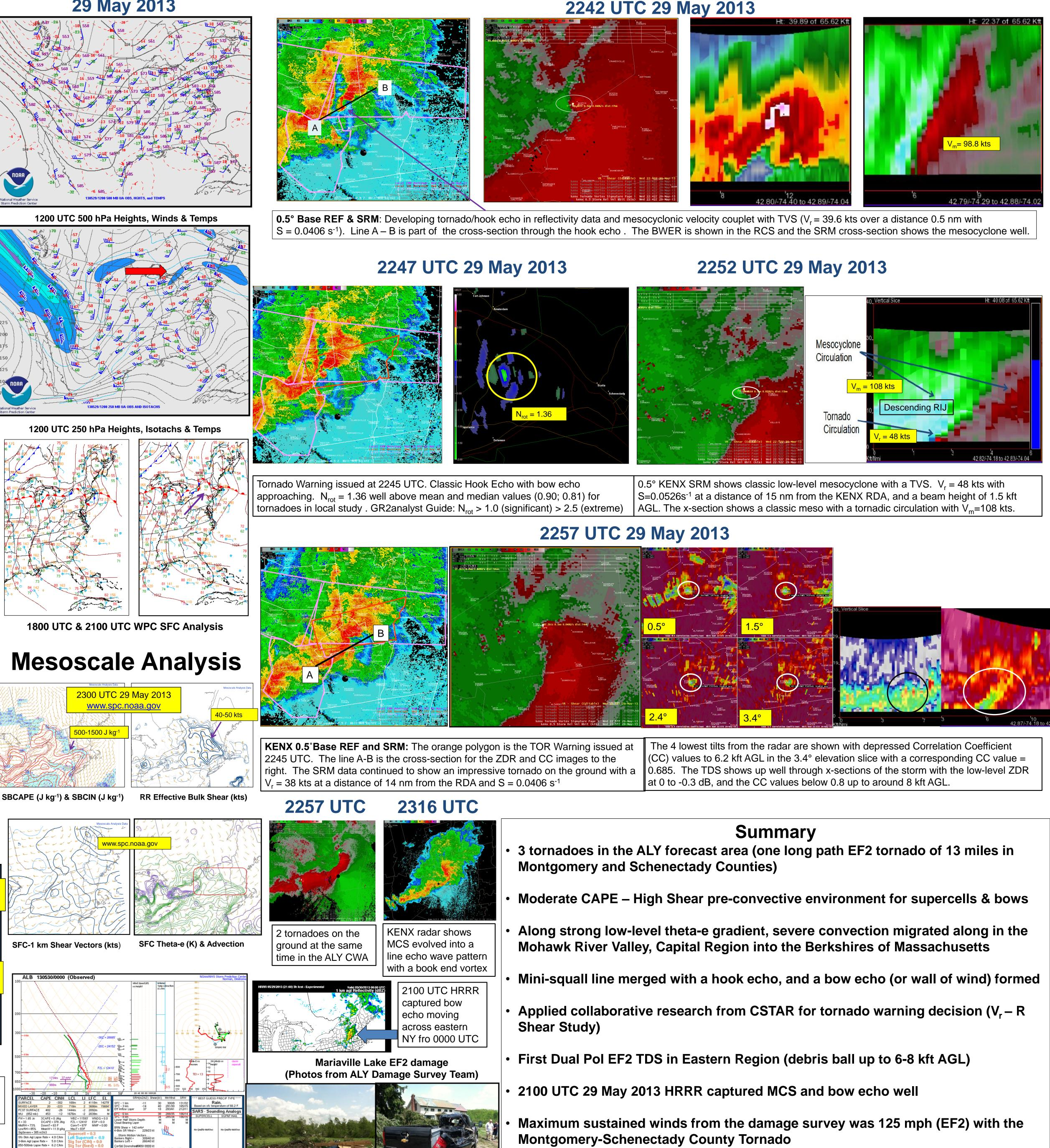


**Synoptic Overview** 









0000 UTC 30 May 2013 ALY Sounding



# **Storm-Scale Analysis**