

Simulation of observation and calibration for Joint OSSEs

Michiko Masutani[1,2,#], Jack S. Woollen[1,+], Zaizhong Ma[2,\$], Tong Zhu[3,@], Haibing Sun[3,%], Nikki Prive[4,@], Yuanfu Xie[4], Lars Peter Riishojgaard, [2,\$,5], Dave Emmitt[6], Sid Wood[6], Steve Greco[6], Ellen Salmon[5], Bill McHale[5], Thomas J. Kleespies[3], Guan Ping Lou[1+], FangLin Yang[1,+] Ronald Vogel[3,+], Diane. Stokes[1], Kate. L. Howard[1,+], Fuzhong Weng[3], Yong Han[3]

> [1]NOAA/National Centers for Environmental Prediction (NCEP) [2]Joint Center for Satellite and Data Assimilation (JCSDA) [3]NOAA/ NESDIS/STAR, [4]NOAA/Earth System Research Laboratory (ESRL) [5] NASA/GSFC [6]Simpson Weather Associates # Wyle Information Systems, McLean, VA, +IM Sciance Group)IMSG), MD \$Goddard Earth Science and Technology Center, University of Maryland, Baltimore, MD, @Cooperative Institute for Research in the Atmosphere (CIRA)/CSU, CO %Perot System Government Services, Virginia

OSSE:Observing Systems Simulation Experiments http://www.emc.ncep.noaa.gov/research/JointOSSEs/



Full OSSEs

There are many types of simulation experiments. Sometimes, we have to call our OSSE a 'Full OSSE' to avoid confusion.

≻A Nature Run (NR, proxy true atmosphere) is produced from a free forecast run using the highest resolution operational model which is significantly different from NWP model used in DAS.

>Calibrations will be performed to provide quantitative data impact assessment.

 \succ . Without calibration quantitative evaluation of data impact is not possible.

OSSE Calibration

Calibration of OSSEs verifies the simulated data impact by comparing it to real data impact. In order to conduct an OSSE calibration, the data impact of existing instruments has to be compared to their impact in the OSSE.

Advantages

>Data impact on analysis and forecast will be evaluated.

>A Full OSSE can provide detailed quantitative evaluations of the configuration of observing systems.

➤A Full OSSE can use an existing operational system and help the development of an operational system

Existing Data assimilation system and vilification method are used for Full OSSEs. This will help development of DAS and verification tools.

International Joint OSSE capability

- Full OSSEs are expensive
 - Sharing one Nature Run and simulated observation save the cost
 - Share diverse resources
- OSSE-based decisions have international stakeholders
 - Decisions on major space systems have important scientific, technical, financial and political ramifications
 - Community ownership and oversight of OSSE capability is important for maintaining credibility
- Independent but related data assimilation systems allow us to test robustness of answers



Joint OSSE Nature Run by ECMWF

Based on discussion with JCSDA, NCEP, GMAO, GLA, SIVO, SWA, NESDIS, ESRL, and ECMWF Andersson, Erik and Michiko Masutani 2010: Collaboration on Observing System Simulation Experiments (Joint OSSE), ECMWF News Letter No. 123, Spring 2010, 14-16.

Low resolution Nature run Spectral resolution : T511 13 month long. Starting May1st,2005 Vertical levels: L91, 3 hourly dump Daily SST and ICE: provided by NCEP Model: Version cy31r1

Supplemental low resolution regular lat lon data

1degx1deg for T511 NR

Pressure level data: 31 levels, Potential temperature level data: 315,330,350,370,530K Selected surface data for T511 NR:

> Two High Resolution Nature Runs 35 days long:Hurricane season: Starting at 12z September 27,2005, Convective precipitation over US: starting at 12Z April 10, 2006 T799 resolution, 91 levels, one hourly dump. *Get initial conditions from T511 NR Not recommended for OSSE*

Note: This data must not be used for commercial purposes and redistribution rights are not given. User are maintained by Michiko Masutani and ECMWF 1

Archive and Distribution of the Nature Run

Copies are available to designated users for research purpose& users known to ECMWF

User list is maintained by Michiko Masutani (NOAA/NCEP) contact:michiko.masutani@noaa.gov

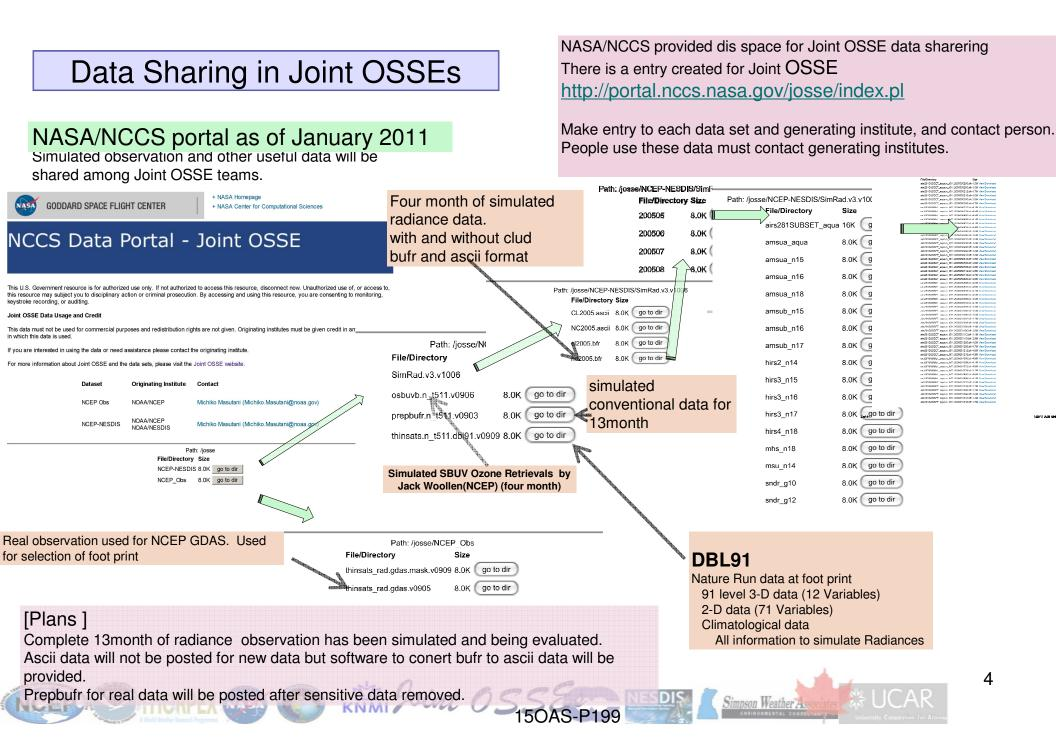
Archived in the MARS system at ECMWF Accessed by external users. Currently available internally as expver=etwu

Complete data set is posted from NASA/NCCS portal

Password protected. Accounts are arranged by Ellen Salmon (Ellen.M.Salmon@NASA.gov)

Gradsdods access is available for T511 NR. The data can be down loaded in grib1, NetCDF, binary. The data can be retrieved globally or selected region.

Provide IP number to :Arlindo da Silva (Arlindo.Dasilva@nasa.gov)



Data posted from Joint OSSE Home page

http://www.emc.ncep.noaa.gov/research/JointOSSEs/

Preliminary simulation which need to be verified Description of data set posted from NASA/NCCS/portal Software used to simulation

Simulated Radiance

JointOSSEs-> Manual -> NCEP_SimObs->NCEP_SimRad

Software used to similate radiance data posted from NCCS portal CRTM used for simulation. CRTM1.2.2 (Different from the version posted from JCSDA website)

Presentation for verification by Tong Zhu and Haibing Sun Link to libraries requres Sample data set

Software to simulate IASI, Metop data has been tested and sample is posted

Simulated TC vital Michiko Masutani (NCEP/EMC Guan Ping Liiu (NCEP/EMC)

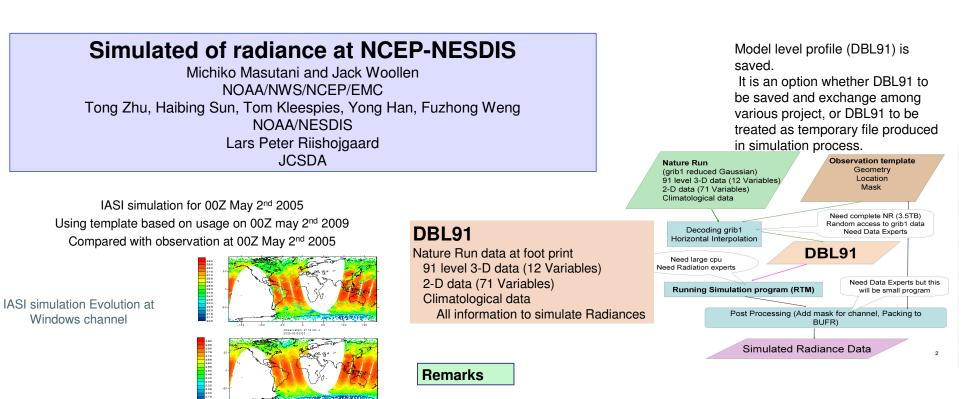
[Simulation of TC vital]

TC vital was simulated using software originally written by Tim Marchock and currently developed by Guan Ping Lou of NCEP.

The simulated observation has not been evaluated.

TC-vital for 13 month The software are posted





IASI simulation over ocean (Clear atmosphere)

After the We appreciate any help Radiance data are also to the simulated radiance us reasonable. The simulated radiance us reasonable. The simulated advantation will be performed Observational error will be performed

Simulation of radiance is done using CRTM REL-1.2.2 but CRTM REL-2.0.2 is available from <u>ftp://ftp.emc.ncep.noaa.gov/jcsda/CRTM/</u> We appreciate if anyone can upgrade these code to REL-2.0.2 and share with Joint OSSE.

NCEP will post simulated observation as progress. First we post from NCEP ftp site to be evaluated. After the data is evaluated it will be transferred to NASA NCCS portal. We appreciate any help in evaluation of the simulated observations.

Radiance data are also being simulated by Environment of Canada using RTTOV •The simulated radiance using CRTM1.2.2, at foot print based on usage by 2005 GDAS is reasonable. The simulated is continued to complete entire period of T511 Nature run. •Observational error will be added based on method developed by T. J. Kleespies. •Calibration will be performed for observational errors

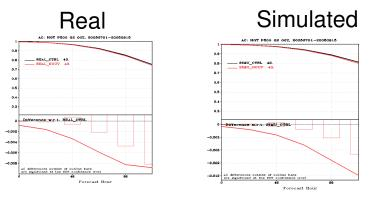
OSSE Calibration

• In order to conduct calibration all major existing observation have to be simulated.

- The calibration includes adjusting observational error.
- If the difference is explained, we will be able to interpret the OSSE results as to real data impact.

• The results from calibration experiments provide guidelines for interpreting OSSE results on data impact in the real world.

• Without calibration, quantitative evaluation data impact using OSSE could mislead the meteorological community. In this OSSE, calibration was performed and presented.



Data denial experiment for RAOB wind showed simulated wind without observational error has about 1.5 more impact compared to real data.

Progress in Calibration at ESRL-NCEP

ESRL and NCEP are working on calibration using data denial method and fits to observation.

Using simulated data by GMAO and additional data from NCEP.

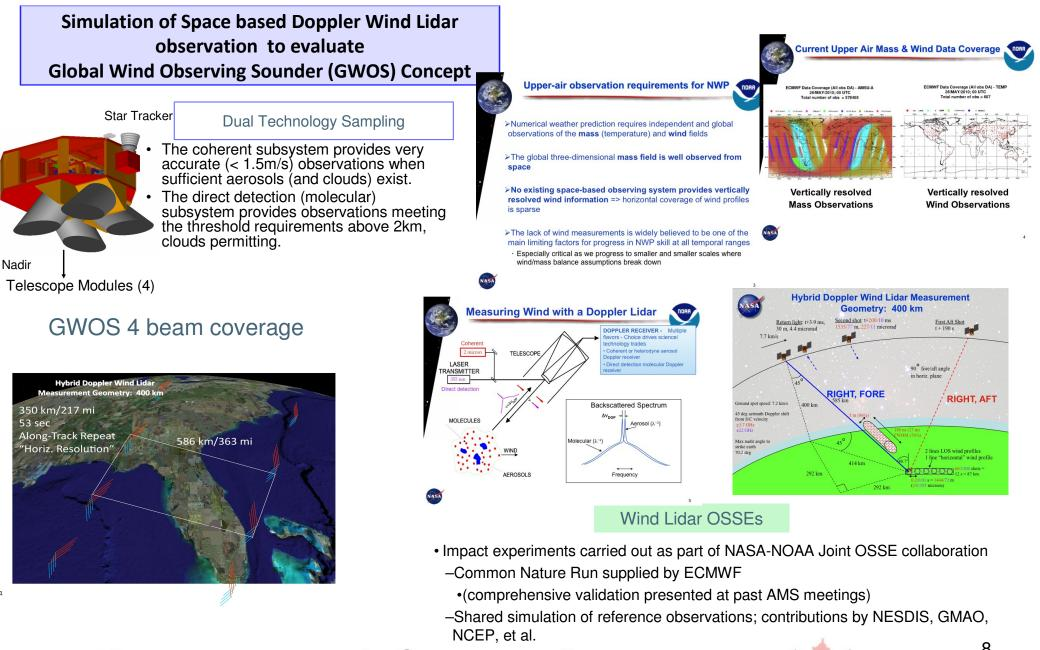
Focused on July-August 2005.

GSI version May 2007.

NCEP upaated OSSE system december 2009) to newer GSI to accommodate DWL and flow dependent error covariances. Some calibrations will be repeated.

- Data denial tests are run for synthetic obs subsets of similar data types
- Analysis impact (global RMS difference in control and data denial analysis) is calculated for synthetic obs and compared to analysis impact for data denial with real archived data from July 2005
- Standard deviation of synthetic errors are adjusted, errors are regenerated
- New data denial case is run and compared to real data, errors adjusted, etc
- Repeat until analysis impact matches real data analysis impact, or until satisfied that calibration is not possible





150AS-P199

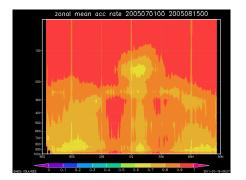
Wind Lidar OSSE project funded by NASA (Kakar and Lee) under ROSES 2007

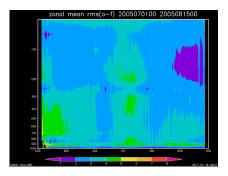
8

OSSE for GWOS DWL

Lars Peter Riishojgaard, Zaizhong Ma Michiko Masutani, Jack Woollen, Dave Emmitt, Sid Wood, Steve Greco

15 IOAS-AOLS Tuesday, 25 January 2011: 9:15 AM 2.5 Observing System Simulation Experiments for a US Wind Lidar space mission







Development of DWL assimilation systems

• DWL data will be assimilated as Line Of Sight (LOS) wind component. Two LOS observation like U and V must produce very similar impact as one vector wind U and V. i.e. Two LOS observation at close location by GWOS will produce a vector wind like impact.


•Variational quality control improve the performance in polar region. (The figure shows a zonally averaged improvement V on day three. Cint=0.05 and maximum is about 0.5m/s in both poles.)







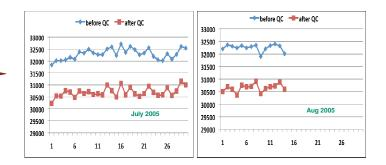




Zonal mean, time averaged rejection rate.

Zonal rime mean (obs-guess)

Number of lidar observations per analysis cycle (shown only for 00Z)



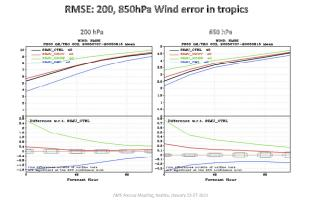
Total rejection rate around 6%

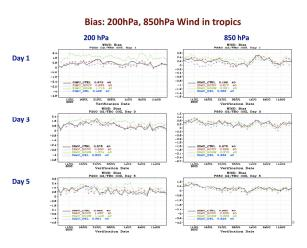


Experiment setup

- NCEP GFS at T-126 horizontal resolution
- "OSSE period": July 01-Aug 15, 2005 (simulated) -Five-day forecast launched every day at 00Z
- -Most observing systems used for routine operational NWP included, except GPSRO and IASI
- · Four experiments, all verified against Nature Run -Simu_ctrl: NCEP GFS analysis assimilating the "observation" data from NR
 - Simu_nouv: CTRL without raob (220, 221 and 232)
- Simu nonw: CTRL without all wind
- Sinu dwl : CTRL + hybrid Satellite lidar wind data


- Simu_ctrl: NCEP GFS analysis assimilating the "observation" data from NR
- Simu nouv: CTRL without raob (220, 221 and 232)
- Simu nonw: CTRL without all wind
- Sinu dwl : CTRL + hybrid Satellite lidar wind data






Anomaly Correlation: NH500hPa Geopotential Height SONU_CTRL 40 SONU_NOOV 40 SONU_NONV 40 SONU_NONV 40 SONU_CTEL 40 w4-9 1% -0.02 HOT_WV1/0 0.9 0.8 0.7 SIMU_CTEL 44 50MU_CTRL 40 50MU_NOUV 40 50MU_NOUV 40 50MU_NOWV 40 50MU_DWL 40 1.2% w0-3 w10-20 0.8%

Anomaly Correlation: SH500hPa Geopotential Height







10 son Weather

Zonally and time averaged improvementby DWL Reduction of the distance from the Nature run

Analysis

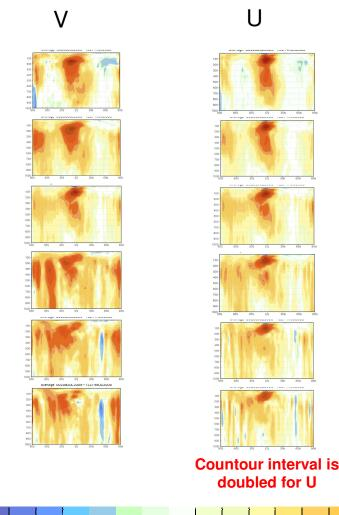
1 day fcst

2 day fcst

3 day fcst

4 day fcst

5 day fcst



Summary and conclusion

The lack of vertically resolved wind observations continue to be a major shortcoming of the Global Observing System

Space-borne wind lidar is the best option to meet this need

- A comprehensive OSSE system has been developed under the Joint **OSSE** collaboration
- Initial results simulating expected impact of GWOS observations on NCEP GFS system are very encouraging
 - Small positive impact in NH extratropics (summer)
 - Larger positive impact in SH extratropics (winter)
 - Very large positive impact in tropics; implications for hurricane forecasting

Outlook

- Extend simulation into hurricane season (several Atlantic hurricanes in Nature Run "Oct 2005")
- Experiment in opposite season (NH winter/SH summer)
- Increased horizontal resolution (T-382 and higher)
- Detailed case studies
- Separate assessments of the impacts of Direct Detection and **Coherent Detection**
- Impact of one, two or four telescopes on spacecraft
- Other orbits, e.g. different altitude, lower inclination
- Impact on applications other than NWP, e.g. chemical transport models

150AS-P199

11

D.4 6.6 0.B -1.2 -6.8 -6.6 -6.4 -6.3 -6.2 -6.1 -6.08 -0.04 0.04 0.08 C2 0.3 .7 _9 C.1 7 28

doubled for U

in Joint 0558

Note on Data impact depend on forecast skill metric

Evolution of GFS Forecast Skill

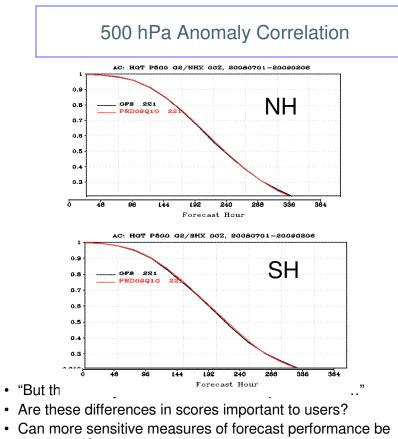
S. Lord and Fanglin Yang (NCEP/EMC)

3 10

-5

1996 1997

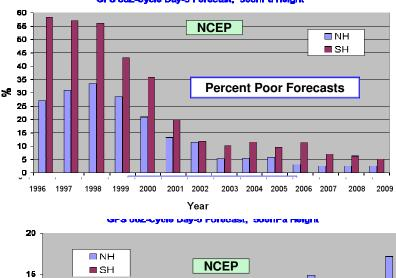
1998



developed?



Does It Make a Difference to How Forecasters Use Product?



Percent good Forecasts

1999 2000 2001 2002

Year

Percent Count of Anomaly Correlations Below 0.7 GFS 00Z-Cycle Day-5 Forecast, 500hPa Height

12

2003 2004 2005 2006 2007 2008 2009

Summary

Remark on Joint OSSEs

•The Joint OSSE Nature runs have been evaluated, posted and made available to research community •Four month of simulated radiance (used in 2005) and ozone data at NCEP-NESDIS are posted from NASA/NCCS portal.

•Radiance data for complete 13 month period is being evaluated,

•The complete 13month long imulated conventional observation were been posted from NASA /NCCS portal.

Related presentations

15 IOAS-AOLS Tuesday, 25 January 2011: 9:15 AM 2.5 Observing System Simulation Experiments for a US Wind Lidar space mission

15 IOAS-AOLS Wednesday, 26 January 2011: 9:15 AM 4.4 A preliminary assessment of UAS data impact on tropical cyclone track forecasts based on a global OSSE system

Tuesday, 25 January 2011: 1:45 PM

3.2 Establishing an aerosol backscatter climatology at .355 and 2.06um for the Global Wind Observing System (GWOS) using CALIPSO data and models

Tuesday, 25 January 2011: 8:30 AM 2.2 Technology and data utility challenges for a Doppler Wind Lidar on the International Space Station Using Full OSSE, various experiments can be performed and various verification metrics can be tested to evaluate data impact from future instruments and data distributions.

It was noted that that while OSSEs can be overly optimistic about the impacts of new observations evaluated in the current data assimilation system, advances in data assimilation skill usually allow us to make better use of observations over time. These advances may, to some extent, be an offsetting factor in that they can help achieve greater impact from new observations in the long run.

Theoretical predictions have to be confirmed by full OSSEs. The results are often unexpected. OSSE results also require theoretical back ups.

OSSE capability should be broadly based (multi-agency) to enhance credibility and to save costs

OSSE funding should include simulation of calibration data and calibration of OSSE.
OSSE funding tends to expect that calibrated OSSE system already exists.
Calibration and simulation of basic observation effort has to be done sharing OSSE resources.

• Without calibration, quantitative evaluation data impact using OSSE could mislead the meteorological community.

Acknowledgement

150AS-P1

The nature runs for Joint OSSEs were produced by Dr. Erik Andersson of ECMWF. We appreciate GMAO to provide initial satellite data for calibration at ESRL. GMAO also provided code to add random error to simulated data.

13