




## **An Online Tropical Synoptic Meteorology Course Package**

Arlene Laing and Greg Byrd UCAR/COMET® Boulder, CO











# University-level online course to meet WMO BIP-M requirements

Tropical
Synoptic
Meteorology
Online Course
Package

- University-level Synoptic course package for the tropics
- Meets substantial portions of WMO BIP-M Synoptic & Mesoscale Met.
- Package includes syllabus, teaching guide, online labs, student projects, sample presentation slides, case studies, other media
- Based on freely available online resources, such as MetEd modules and Introduction to Tropical Meteorology Online Textbook



# Tropical Synoptic Meteorology Online Course package



#### Tropical Synoptic Meteorology Curriculum

W	elcome
C	ourse Overview
C	ourse Outline
T	eaching Guide
	ools for Delivering Online earning
S	etting the Tone
P	reparing Students
	ffective and Engaging Live nline Sessions
U	nit 1: General Review
aı	nd Global Circulation
C	oncepts
	Unit 1 Introduction Presentation
	Learning Objectives
	Topics and Resources
	Case Studies
	Tools
١	Learning Activities and Assignments
	Review Questions
	Quiz Questions
	Supplemental Resources

#### Welcome

Tropical Synoptic Meteorology is a university-level, online meteorology course package. The goal of the course is to fulfill the WMO Basic Instruction Package for Meteorology (BIP-M) requirements for synoptic and mesoscale meteorology, but with an emphasis on the tropics. The course utilizes existing and newly developed resources, including the online textbook, Introduction to Tropical Meteorology (<a href="http://www.meted.ucar.edu/tropical/">http://www.meted.ucar.edu/tropical//textbook 2nd edition/</a>). The course package includes an instructor's guide and model syllabus with learning objectives, sample learning activities, case studies, review questions, quizzes, and guidelines for best practices in online distance learning.

NOTE: This site is a work in progress. The full course package will be available in January 2013.

#### Adapting the Material

Much of the course material is available as documents that you can download and edit for your own use.

https://sites.google.com/a/comet.ucar.edu/tropical-synoptic-meteorology-curriculum/



## **Teaching Guide**

Welcome

Course Overview

Course Outline

**Teaching Guide** 

Tools for Delivering Online Learning

Setting the Tone

**Preparing Students** 

Effective and Engaging Live Online Sessions

"... rules of conduct for forum ..."

Teaching Guide >

Setting the Tone

Open in Google Docs for downloading or printing

Tropical Synoptic Meteorology

"... supportive and engaging learning environment ..."

Setting the Tone: The Online Learning Environment

A successful course, whether online or in a classroom, calls for a supportive and engaging learning environment. It is up to you as an instructor to foster this environment by providing the students with clear expectations and guidelines for conduct and by being a role model for proper communications. For online courses, providing course support and generating engagement can be particularly challenging.

#### Establish Expectations and Social Connections Early

With online courses, it's very import with responses to student inquiries. A students with an email or posting on t Discussion Forums" in this Teacher's

"... start communications early ... be prompt with responses "

something about themselves, their interest in the course, or where they plan to apply the knowledge learned from the course. You could also set up a forum or a Facebook group that serves as a social venue for students.

#### Clear and Consistent Expectations


"... detailed instructions, clear expectations ..."

Course websites should contain all the relevant in a state of the situated and to complete assignments. Assignments need to be delivered with detailed instructions, clear expectations, and backed-up with prompt replies to inquiries.



## **Developing Course Material**

- Determined which parts of BIP-M synoptic and mesoscale requirements are applicable to tropics
- Identified existing training (e.g., online tropical textbook)
- Created new content to fill gaps
- Learning activities & Synoptic Laboratory exercises
  - Use of reliable, stable archives such as NOAA, NRL, EUMETSAT
  - Guidelines for activities, e.g., how students should present assignments







#### **Course Outline**

Unit 1: General review and global circulation concepts

**Unit 2: Tropical disturbances** 

**Unit 3: General Mesoscale phenomena** 

- Learning Objectives
- Topics and Resources
- Case Studies
- Tools
- Learning Activities and Assignments
- Review Questions
- Quiz Questions
- Supplemental Resources



#### **Introduction Slides for Each Unit**

Welcome

**Course Overview** 

Course Outline

**Teaching Guide** 

Tools for Delivering Online Learning

Setting the Tone

**Preparing Students** 

Effective and Engaging Live Online Sessions

Unit 1: General Review and Global Circulation Concepts

#### Unit 1 Introduction Presentation

**Learning Objectives** 

**Topics and Resources** 

**Case Studies** 

Tools

Learning Activities and Assignments

**Review Questions** 

**Quiz Questions** 

Supplemental Resources Unit 1: General Review and Global Circulation Concepts >

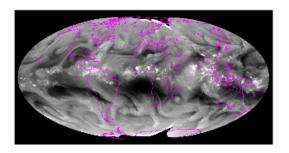
**Introduction Presentation** 

**Open in Google Docs** for downloading or printing.



# Unit 1: General review and global circulation concepts

- Approximately 3-4 weeks
- Review of basic dynamic and physical meteorology
- Review of midlatitude weather and comparison with tropics
- Exploration of global circulation concepts and tropical circulations



4/10/2012

Produced by The COMET® Program

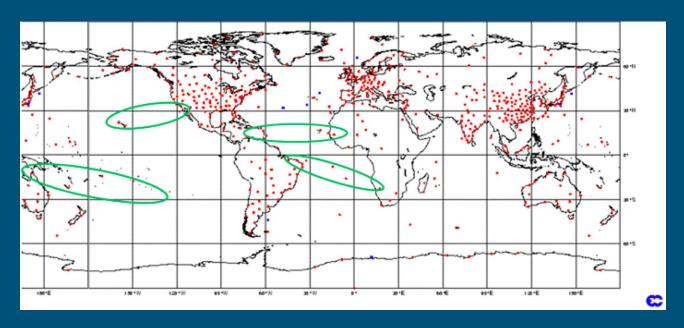
▶ **→** | Slide 2 ▼ | **□** 🌣

Google docs

Open Tropical Synoptic Meteorology Unit1 Introduction.pptx



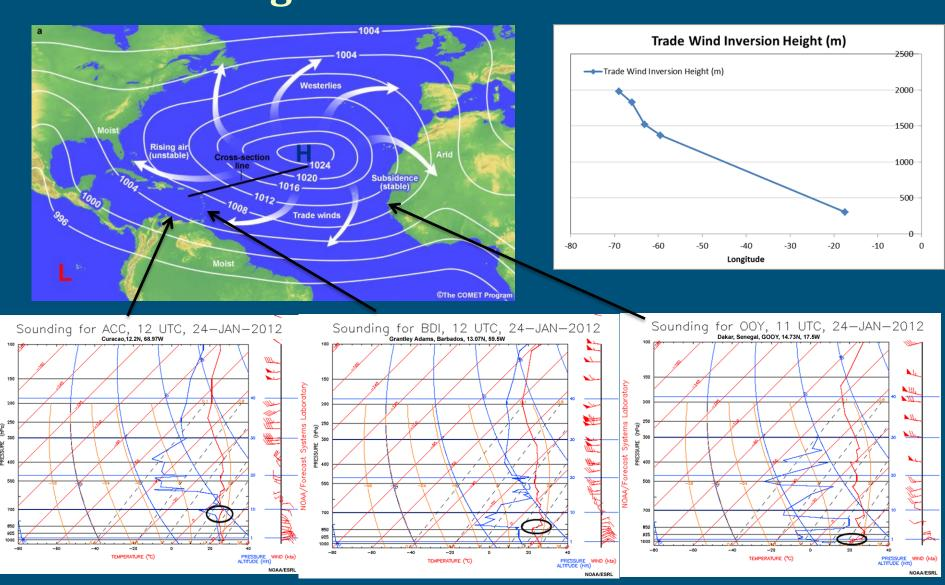
## **Unit 1: Example Assignment**



- Understand relationship between semi-permanent surface pressure systems and trade wind inversion
- Understand how that relationship influences east-west variation in cloud layer height across tropical oceans.
- Estimate inversion base from soundings, graph height across ocean basin, compare reality and conceptual model, explain similarities and differences based on synoptic conditions



## **Unit 1 Assignment: Trade Wind Inversion**





## **Unit 2: Topics and Resources**

Unit 2: Tropical

Disturbances

Unit 2 Introduction Presentation

**Learning Objectives** 

**Topics and Resources** 

**Case Studies** 

Tools

Learning Activities and Assignments

**Review Questions** 

**Quiz Questions** 

**Supplemental Resources** 

Unit 2: Tropical Disturbances >

#### **Topics and Resources**

Open in Google Docs for downloading or printing.

- 1. Tropical waves
  - a. African Easterly Waves

http://www.meted.ucar.edu/tropical/synoptic/Afr E Waves/

This section describes characteristics of African easterly waves including horizontal and vertical structure, evolution, speed, frequency, methods of tracking, and their downstream transformation over the Atlantic, Caribbean, and East Pacific. Mechanisms for wave formation are presented. Also explored are differences between waves that develop into tropical cyclones and those that do not. Extratropical interactions are also examined.

b. Equatorial Waves

Introduction to Tropical Meteorology, Section 4.1.2,

http://www.meted.ucar.edu/tropical/textbook\_2nd\_edition/navmenu.php?tab=5&page=1.2.0

This section describes the space and time scales, speed, and cloud and precipitation patterns of equatorial waves. Examine Kelvin waves (Section 4.1.2.1), equatorial Rossby waves (Section 4.1.2.2), mixed Rossby-gravity waves (Section 4.1.2.3), areas where equatorial waves have greatest impact including on tropical cyclone genesis (Section 4.1.5.1), how to monitor and forecast equatorial waves (Section 4.1.5.2). An operational focus section has links to other examples of equatorial waves,

http://www.meted.ucar.edu/tropical/textbook 2nd edition/navmenu.php?tab=5&page=4.0.0

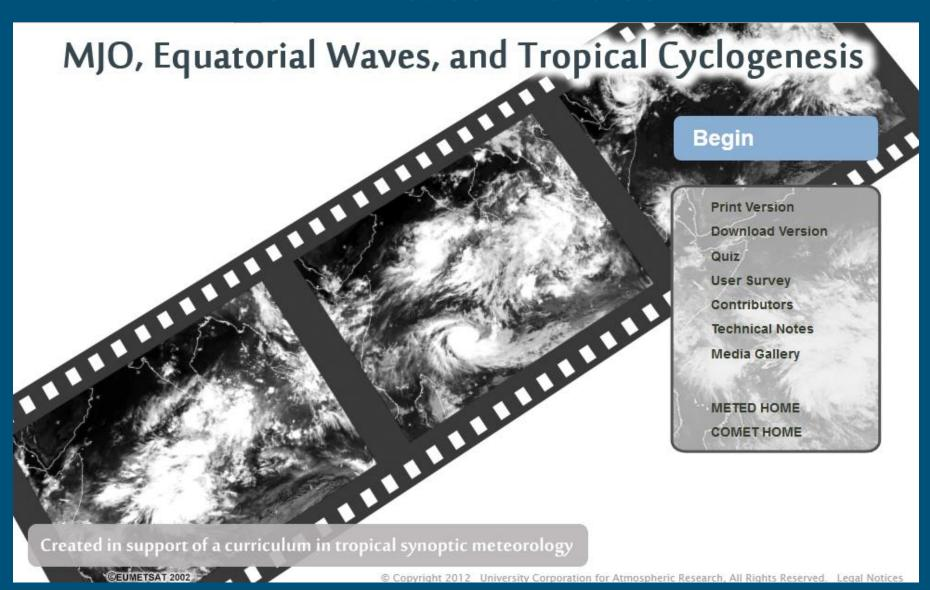
- c. Synoptic analysis of equatorial waves Introduction to Tropical Meteorology, Section 9.3.3
  - http://www.meted.ucar.edu/tropical/textbook\_2nd\_edition/navmenu.php?tab=10&page=3.3.0

The second part of this section describes how to identify equatorial Rossby waves and mixed Rossby-gravity waves using 850 hPa synoptic charts and satellite images.

d. Madden Julian Oscillation (MJO)




#### **Unit 2: Case Exercise**





## Unit 2: Case Exercise (Indian Ocean)

#### MJO, Equatorial Waves, and Tropical Cyclogenesis





Unit 3:
Suggested
Learning
Activities
and
Guidelines

Tropical Synoptic Meteorology

The COMET® Program

#### Unit 3: General Mesoscale Phenomena

#### Learning Activities and Assignments

Explore triggers of convection in the tropics. Mountain peaks, easterly waves, diurnal
heating, and island tails. Identify the areas of the tropics that will be typically affected by
each and show the differences in areal extent.

Flip the exercise and make it into a discussion using a satellite animation, where student identify examples, then ask what the differences are. Pinpoint areas where it is hard to identify the source and discuss them.

Useful sites for imagery

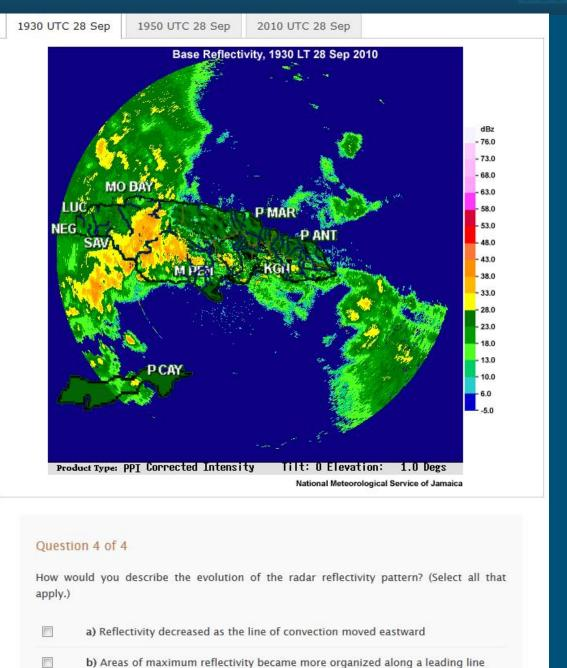
- US Navy NRL Real-time and archive images, <a href="http://www.nrlmry.navy.mil/sat\_products.html">http://www.nrlmry.navy.mil/sat\_products.html</a>
- US Navy NRL Archive Directories, <a href="http://www.nrlmry.navy.mil/archdat/">http://www.nrlmry.navy.mil/archdat/</a> (three weeks)
- NOAA RAMSDIS Tropical Images, http://rammb.cira.colostate.edu/ramsdis/online/tropical.asp
- CIMSS, http://www.ssec.wisc.edu/data/
- <u>EUMETSAT</u> Real-time and archive, topical images, case studies, <u>http://www.eumetsat.int/Home/Main/Image\_Gallery/index.htm?l=en</u> (one week)
- Have students identify the causes of/conditions that produce local scale winds in their area, by constructing a wind rose for their city or town (or by finding one in a local climatology). What effects do these local winds have on the local weather?

Guidelines for activity
Global climate data is available from the US National
Climatic Data Center (NCDC) website
(http://www.ncdc.noaa.gov/), which is searchable by
WMO Station ID, by country, and region, or using their
interactive map, http://gis.ncdc.noaa.gov/map/cdo/
Students submit powerpoint presentation with their wind
rose and explanation for the effects on their local weather.



Unit 3: Case Study

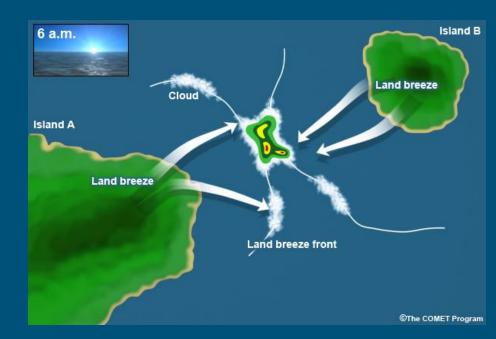
Severe
Weather
and
Flooding in
Jamaica





#### **New Course Resources**

- MJO, Equatorial Waves, and Tropical Cyclogenesis
- Jet Streams
- Tropical Mesoscale and Local Circulations
- African Easterly Waves
- Tropical Mesoscale Convective Systems
- Tropical Severe Local Storms
- Tropical-Extratropical air mass interactions





## **Institutions Planning to Adopt Course**

- University of South Pacific (Feb 2013)
- University of the West Indies (2013 academic year)
- University of Costa Rica



### Thanks!

**Questions?** 

**Contact:** 

laing@ucar.edu

https://sites.google.com/a/comet.ucar.edu/tropical-synoptic-meteorology-curriculum/